

Leon County Department of Development Support and Environmental Management

Street Naming Notification Information for Leon County And The City of Tallahassee, FL.

October 2023





Leon County Department of Development Support and Environmental Management



DATE: October 12, 2023

TO: Distribution List

FROM: Lisa Scott, Leon County Addressing Program Coordinator

SUBJECT: Street Name Communications for Leon County and the City of

Tallahassee Florida for October 2023

The Department of Development Support and Environmental Management has approved this information packet for both Leon County and the City of Tallahassee. A location map of each street is included for reference.

LEON COUNTY JURISDICTION NEW STREET NAME NOTICE

Located in Township and Section 44-13, 1S 4W. *RAINFOREST TRL* – this street is private and unpaved with an address range of: 4121-4149. For street sign fees associated with this newly named roadway contact the LC/PW Sign Shop Division.

CITY OF TALLAHASSEE JURISDICTION NEW STREET NAME NOTICE

For additional information contact the City of Tallahassee Growth Management Department at (850) 891-7100 or by email at <u>Addressing@talgov.com</u>

Landon Hills a Public Subdivision - *Landon Hills Dr.* Located in Township and Section 14-17, 2N 1E, branching east off Bull Headley Road and south of Bannerman Drive.




APPROVED BY THE LEON COUNTY DEPARTMENT OF DEVELOPMENT SUPPORT AND ENVIRONMENTAL MANAGEMENT ADDRESSING PROGRAM

Located in Township and Section 44-13, 1S, 4W

RAINFOREST TRL

The street is private and unpaved with an address range of: 4121 - 4149

Contact the Leon County Public Works Sign Shop Division at (850) 606-1400 for the street sign fees associated with this new street name.

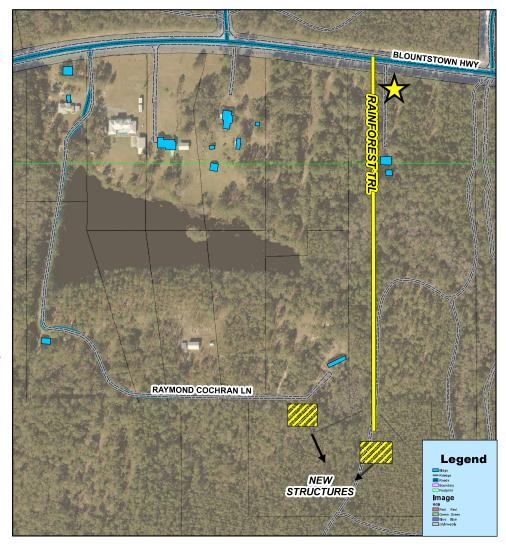






TE: This product has been complete from the most accurate source data to muce no County. Property and promises of the Local County Property Appraisar's Office. However, this product is for reference purposes only and is not to be construed as a legal document or survey instrument. Any relations on the information contained herein is at the user's own risk. Lean County, the Cylor Platitizense and the Lean County for Poperty Appraisar's Office assume no responsibility for any use of the information contained herein or any loss residuing therefrom.

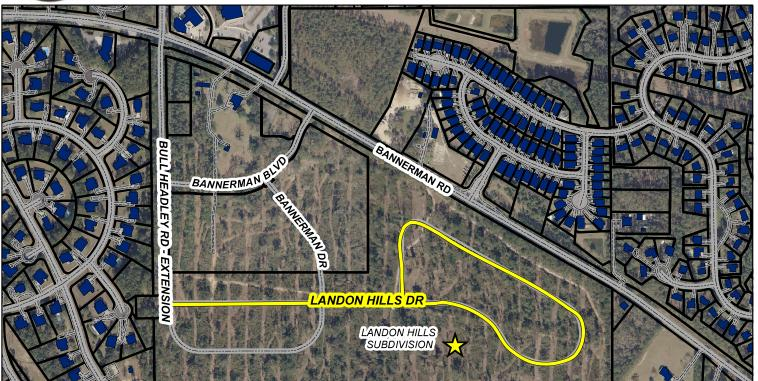
LEON COUNTY FL. NEW STREET NAME NOTIFICATION MAP






THE CITY OF TALLAHASSEE FL NEW STREET NAME NOTIFICATION MAP

APPROVED
BY THE LEON COUNTY DEPARTMENT OF
DEVELOPMENT SUPPORT AND ENVIRONMENTAL MANAGEMENT
ADDRESSING PROGRAM







LANDON HILLS A PUBLIC SUBDIVISION Located in Township and Section 14-17, 2N 1E

- 1. Landon Hills Dr.
- 2. Bull Headley Rd. Extension
- 3. Bannerman Dr. Extension

For additional information regarding the address range for this project contact City of Tallahassee Growth Management at: Addressing@talgov.com





TE: This product has been compiled from the most accurate source data from Lean County, the City of Talahassee, and the Lean County Properly Application Stock. However, this product is for reference purposes only and is not to be construed as a legal document or survey instrument. Any relance on the information contained between is at the user's own mix. Lean County, the City of Talahassee, and the Lean County Properly Approach's Office assume no responsibility for any use of the information contained hereins.